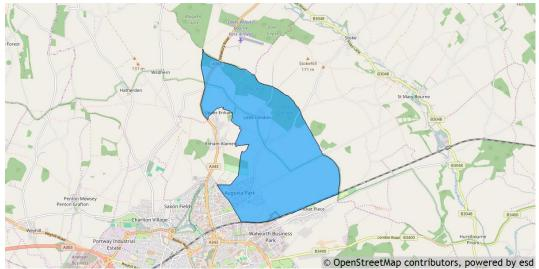
### Smannell parish profile

This profile provides a summary of the latest available information on the demographic make-up of the Smannell parish within Test Valley. It looks at information on topics such as the population structure, economic, housing, health and educational information for the parish.

Smannell is one of the 59 parishes in Test Valley. It has an area of 922 hectares which represents 1.5% of the total area of Test Valley.



**Elected representatives** 

	Test Valley Borough Councillors
	Cllr Alexander Brook
	Home: 01264 321353
Hampshire County Councillor	Mobile: 07801 936474
	Email: <u>cllrabrook@testvalley.gov.uk</u>
Cllr Timothy Rolt	
Home: 01264 358365	Cllr Phil North
Mobile: 07795 204233	Mobile: 07732 423023
Email: timothy.rolt@hants.gov.uk	Email: <u>cllrpnorth@testvalley.gov.uk</u>
	Cllr Tracey Preston
	Mobile: 07775 927161
	Email: <u>cllrtpreston@testvalley.gov.uk</u>
Smannell Parish Council Chairman	Smannell Parish Council Clerk
Cllr Rod Bowker	Alannah Carrott
Daytime: 01264 357201	Tel: 07887520214
Email: rod_bowker@hotmail.com	Email: smannellpc@gmail.com





### Residents

The estimated 2016 population of Smannell parish is 3,065. This is expected to rise to 4,256 by 2021 (an increase of 38.9%).

Smannell's resident population is 51.0% female and 49.0% male.

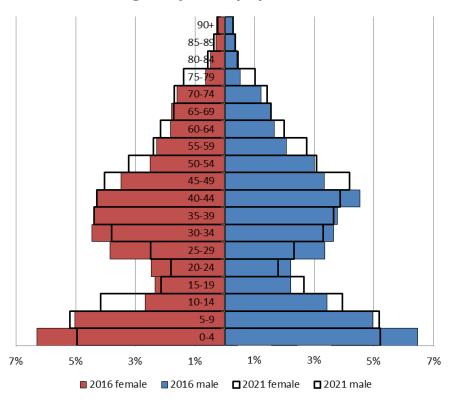
**Young people (0-19)** currently make up 33.4% of Smannell's population; this is expected to remain the same up to 2022.

**Young adults (20-39)** currently make up 28.2% of the parish's population; this is expected to fall to 23.5% by 2021.

**Middle aged residents (40-64)** currently account for 29.0% of Smannell's population; this is expected to increase 32.0% by 2021.

Those **aged 65 and over** make up 9.4% of the parish's population; this is expected to rise to 11.0% by 2021.

Those **aged 85 and over** currently represent 1.1% of the population; this is expected to increase slightly to 1.3% by 2021.



### Age of parish population

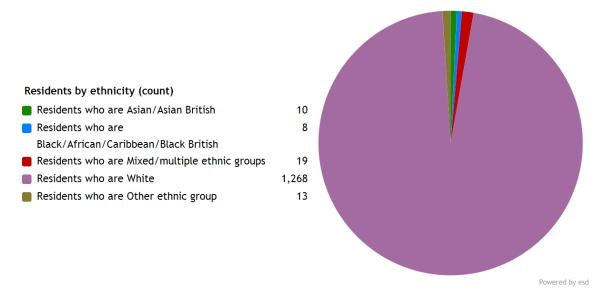




#### Ethnicity

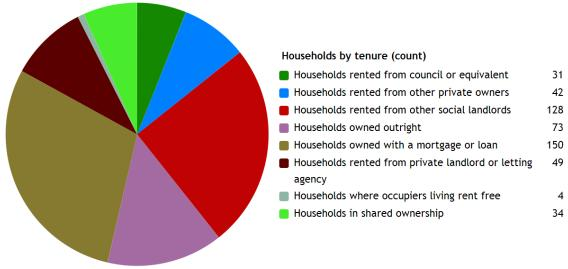
The largest ethnic group in Smannell is "White" at 96.2% of the parish's population. That compares with a figure of 95.9% for Test Valley as a whole and 95.0% for Hampshire.

The second largest ethnic group (1.4%) is "Mixed/multiple". That compares with 1.3% for Test Valley as a whole and 1.4% for Hampshire



#### Households

Smannell parish has **511 households**, which represent 1.1% of Test Valley's 47,626 households. The household split by tenure is shown below (tenure refers to the financial arrangements under which a home is occupied).



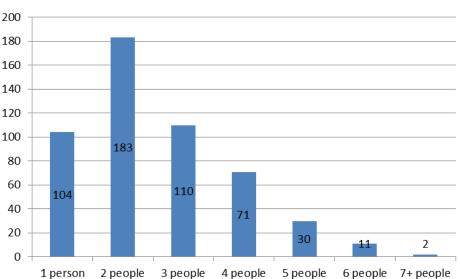
Powered by esd





The largest proportion of properties (43.6%) are **owned by those who live in them**. This is lower than the Test Valley average of 70.4%.

17.8% of Smannell households are **privately rented**, and 31.1% are **socially rented**. This compares to 12.9% and 14.4% respectively across Test Valley.



# Households by number of residents

35.8% of Smannell's households are occupied by two people, and 20.4% by one person. 43.8% of the parish's households are occupied by more than two people.

Smannell has 127 households with **dependent children aged 0 to 4**. That represents 24.9% of the parish's households.

221 households in the parish have **dependent children of all ages**. That represents 43.3% of the parish's households.

#### House prices

According to Zoopla, the average house prices (as of September 2016) in the villages of Smannell parish are:

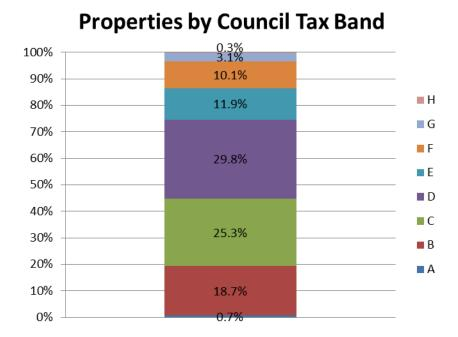
- In **Smannell** the average house price is **£766,106**. This has increased by 23.7% in the last five years.
- In Little London the average house price is £500,028. This has increased by 23.1% in the last five years.

It is estimated that **40.4% of households in the Andover area of Test Valley cannot afford to buy a private property**. The Andover area includes the wards of Alamein, Charlton, Harroway, Millway, St Mary's and Winton.





#### **Council Tax Bands**



19.4% of Smannell properties are at the **lower** end of the property market (Bands A and B). This compares to 22.2% for Test Valley as a whole.

67.0% of the parish's properties are in the **middle** range of the property market (Bands C to E). This compares to 60.8% across the whole borough.

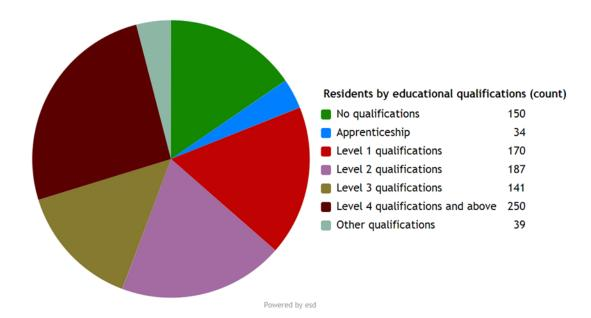
13.5% of Smannell's properties are at the **higher** end of the property market (Bands F to H). This compares to 17.1% of all Test Valley properties.





### Education

25.8% of Smannell's residents have achieved **level 4 qualifications** and above compared to 30.5% in Test Valley as a whole. 15.5% of Smannell's residents have **no qualifications** compared to 18.4% in Test Valley.



No qualifications	No academic or professional qualifications.
Level 1	1+O level passes, 1+CSE/GCSE any grades, NVQ level 1, Basic/Essential skills, NVQ Level 1.
Level 2	5+O level passes, 5+GCSEs (grades A*-C), 1 A level, 2-3 AS levels, City and Guilds Craft, NVQ level 2.
Level 3	2+A levels, Higher School Certificate, NVQ level 3, City and Guilds Advanced Craft, BTEC National.
Level 4/5	Degree (e.g. BA, BSc) higher degree (e.g. MA,PhD, PGCE), NVQ levels 4 and 5, qualified teacher, nurse or accountant status, BTEC Higher.
Other qualification	Level unknown, vocational/work-related qualifications, foreign qualifications.



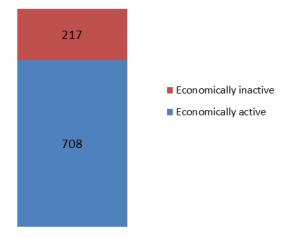


#### Employment

75.5% of Smannell residents aged 16-74 are **economically active**, compared to 73.4% of Test Valley residents. This includes people in full, part and self-employment, those who are actively seeking a job, and full-time students.

The remaining 24.5% of residents aged 16-74 are **economically inactive**, compared to 26.6% of Test Valley residents. This includes people who are retired, long-term sick or disabled, or who look after the home and family.

## **Economic activity (count)**



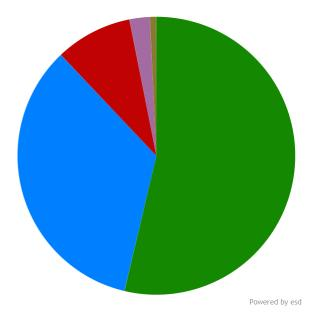
#### Health

Smannell has 31 (2.4%) residents that report being in **bad health** and 10 (0.8%) residents that report being in **very bad health**.

#### Residents by level of health (count)

Very good health	708
📒 Good health	451
📕 Fair health	118
Bad health	31

Bad health 31Very bad health 10







#### **Community plans**

Details of any community planning exercises your parish is undertaking can be added here. Please get in touch with the Policy Team at the email address below and we will be more than happy to add information at your request.

#### Local facilities

Food stores	None
Other shops	None
Primary schools	Smannell and Enham Church of England Primary School Endeavour Primary School
Secondary schools	None
Health facilities	None
Leisure facilities	Finkley Down Farm
Public houses	The Oak
Community facilities	Augusta Park Community Centre
Churches	Christ Church
Local recycling centres	Augusta Park Community Centre



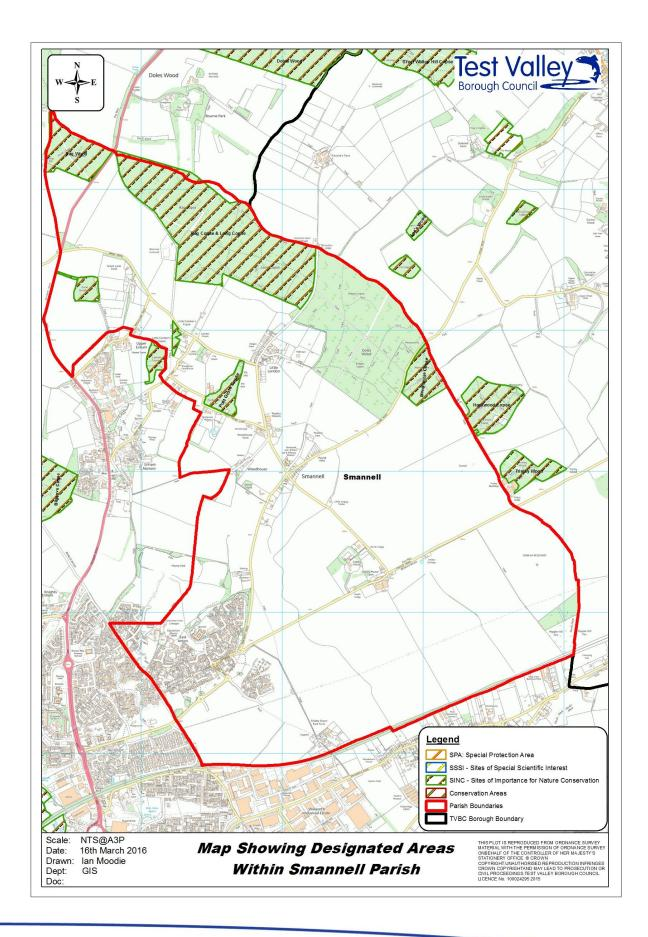


## Public and community transport

Cango service C3	
This bus service runs between Andover bus station and Enham Alamein via several Test Valley villages, including Smannell.	Further community transport information for Test Valley can be found on Hampshire County Council's website:
More information about the route and the timetable can be found online at: <u>http://bit.ly/2epJfMV</u>	http://bit.ly/2ecJuLK











#### Additional information

The information in this profile has been prepared by Test Valley Borough Council's Policy Team in partnership with the Local Government Association. If you would like further information, please contact the Policy Team on 01264 368000 or policyteam@testvalley.gov.uk, and we will be happy to work with you to provide a more detailed profile.

This profile contains key information for you to use to contribute to the development of a Neighbourhood Plan or other community project. If you know of any additional information about the parish that may be of use (for example, information on local facilities) please get in touch and we will endeavor to work with you to add to or change the profile.

Please note that most of the data featured in this profile is taken from the 2011 Census, whilst the population data is taken from Hampshire County Council's 2016 Small Area Population Forecast. Therefore, there is some discrepancy in population figures.



